

PRESENTATION OVERVIEW DAM REMOVAL: UNIFYING GOALS & IDEALS SETTING THE STAGE CLIMATE as CONTEXT LANDSCAPE as KEY CONTEXTUAL LIMITATION URBAN → SEMI-URBAN → RURAL EMBRACING COMPLEXITY/ENCOURAGING ACCESS CASE STUDIES & APPROACHES ADAPTIVE PERMITTING for ADAPTIVE MANAGEMENT



UNIFYING GOALS AND IDEALS

FREE THE RIVER

HABITAT & HYDRAULIC CONNECTIVITY

DAM REMOVAL IS A PUBLIC GOOD

DAM REMOVAL SAVES MONEY

ELIMINATE THREAT OF FAILURE

PROMOTE HUMAN CO-BENEFITS WHERE APPROPRIATE

RIVER ACCESS & NATURE EDUCATION

PROCESS-BASED RESTORATION

COST-EFFECTIVE CONSTRUCTION

LET NATURE DO THE WORK

SELF-SUSTAINING

SLOW THE FLOW

REDUCE PEAK FLOWS / MITIGATES STORM DAMAGES

REDUCE STREAMBANK EROSION

REDUCE DOWNSTREAM FLOODING RISK



CLIMATE ADAPTATION





MASSACHUSETTS MVP PROGRAM

DAM REMOVAL: CONTINUUMS

LANDSCAPE CONDITIONS

HIGHLY CONSTRAINED
URBANIZED/DEVELOPED
HEAVY PUBLIC INTERACTION
CONTAMINATION

UNCONSTRAINED SETTING
UNDEVELOPED/RURAL
NATURALIZED
CLEAN SITE



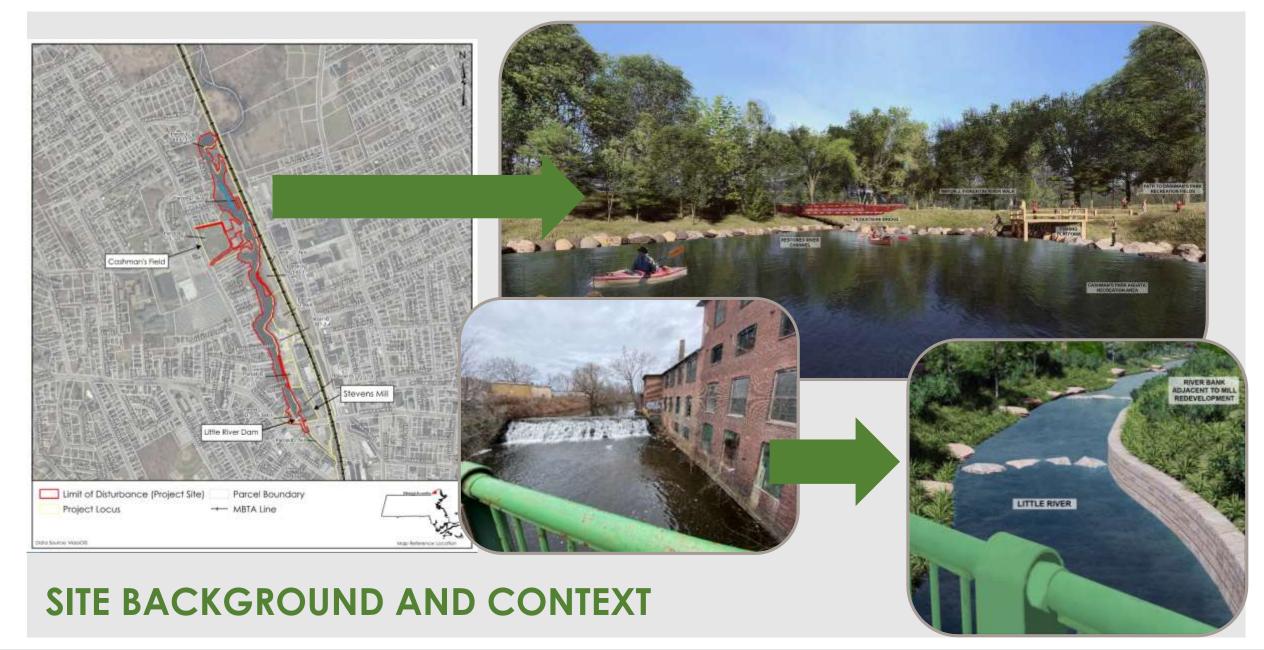
RESTORATION APPROACHES

FORMED CHANNEL
ONE-AND-DONE
HIGHLY ENGINEERED
HEAVY-TOUCH

SELF-DIRECTED RESTORATION
ONGOING MONITORING/TWEAKS
PROCESS-BASED RESTORATION
LIGHT-TOUCH

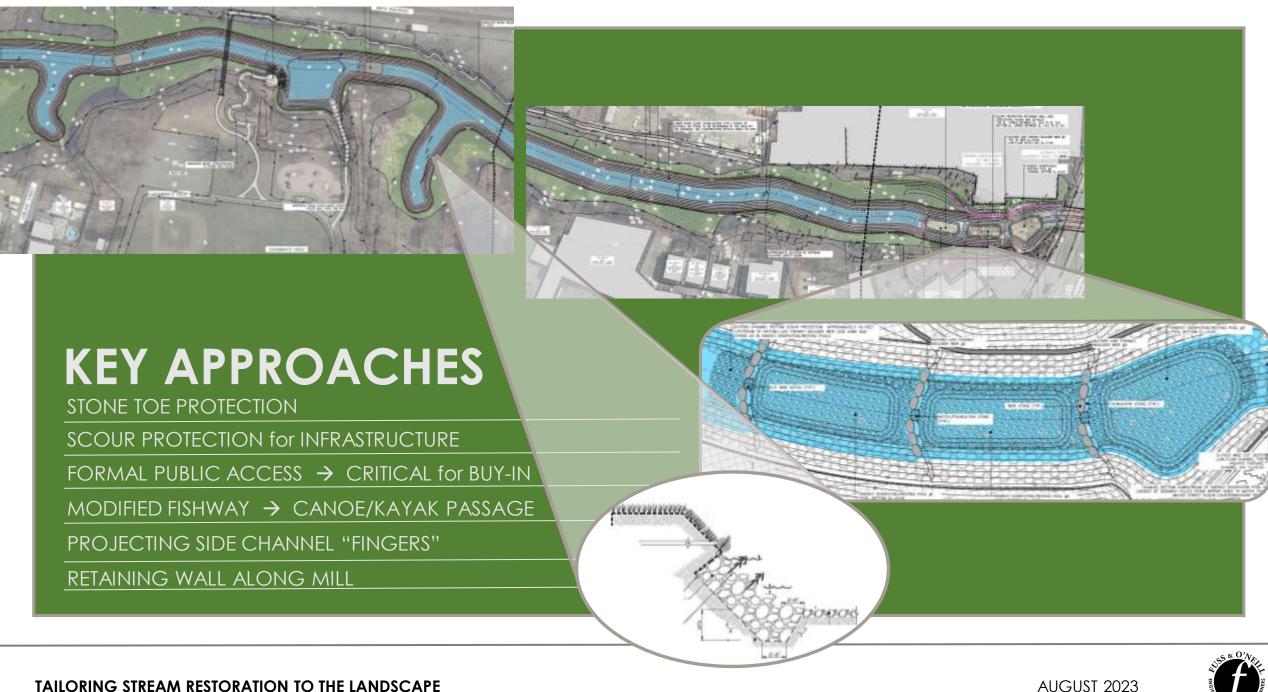
LITTLE RIVER DAM REMOVAL HAVERHILL, MA

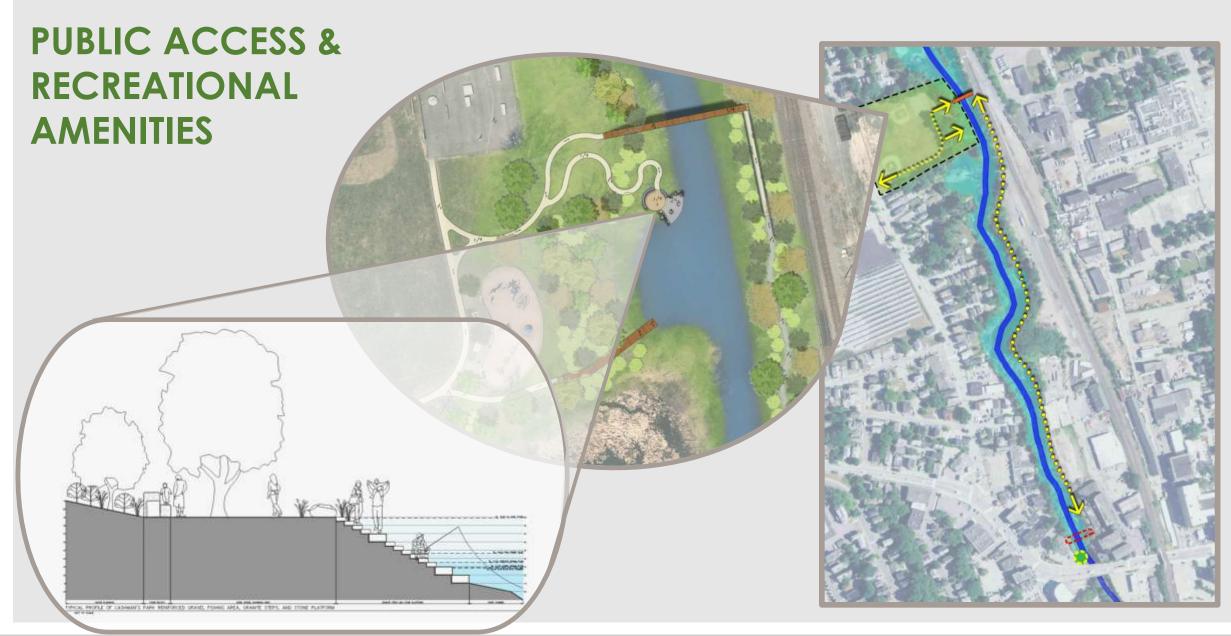
— BETWEEN A ROCK (RAIL LINE) & A HARD PLACE (HOUSES) —



LITTLE RIVER: HIGHLY URBANIZED










TITUS POND SOUTH HADLEY, MA

— SEMI-URBAN OPEN SPACE —





TITUS POND/ QUEENSVILLE DAM

DAM SUPPORTS STATE ROUTE

1.5 ACRE IMPOUNDMENT

UNDERUTILIZED CONSERVATION AREA

WATER QUALITY CONCERNS



TITUS POND: SUBURBAN OPEN SPACE





PROJECT GOALS

ELIMINATE JURISDICTIONAL STATUS

ADDRESS WATER QUALITY ISSUES

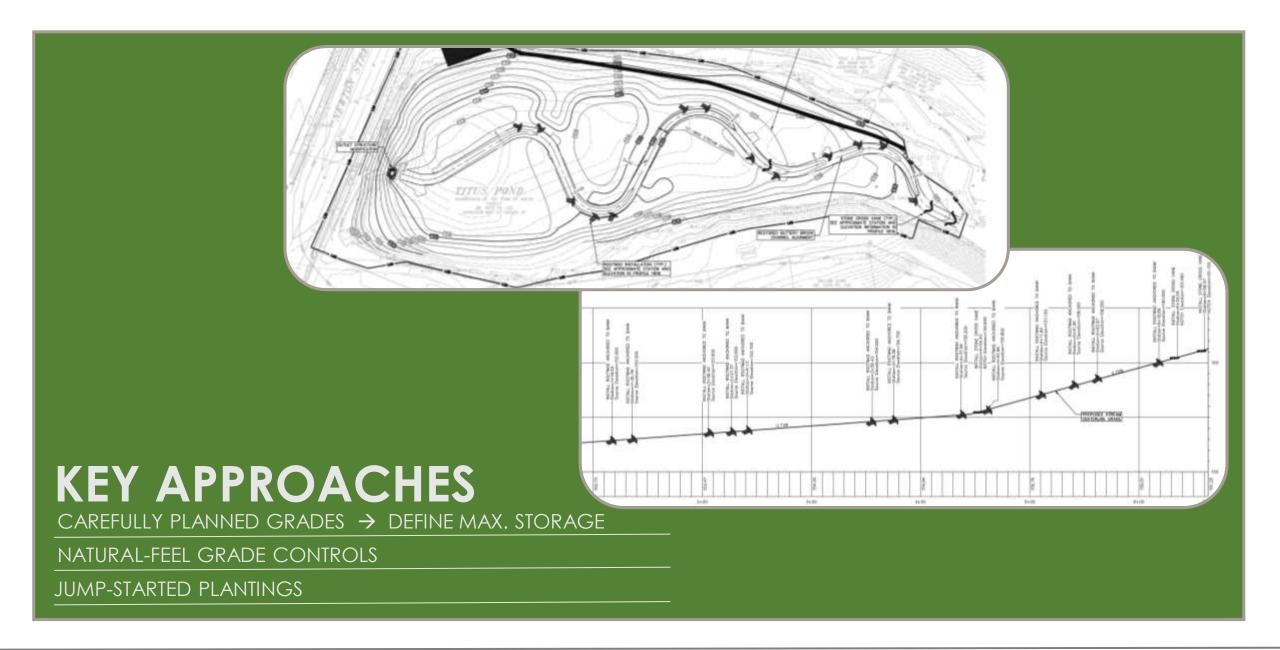
CREATE AN IMPROVED
CONSERVATION AREA

MANAGE STORMWATER

REDUCE DOWNSTREAM FLOODING
RISK AND EROSION








TITUS POND RESTORATION CONCEPTUAL DESIGN QUEEN CIRCL **PLAN LEGEND**

- 1. NEW OUTLET CONFIGURATION
- 2. RESTORED LOW FLOW BUTTERY BROOK STREAM CHANNEL
- 3. EXISTING LOW FLOW BUTTERY BROOK STREAM CHANNEL
- 4. CREATED MARSH WETLAND COMPLEX
- 5. CREATED SCRUB/SHRUB WETLAND COMPLEX
- 6. CREATED FORESTED WETLAND COMPLEX
- 7. TRAIL HEAD OVERLOOK BOARDWALK CONNECTION TO SIDEWALK AT ROUTE 116

- 8. BOARDWALK OVERLOOK WITH SEATING AND EDUCATIONAL SIGNAGE
- 9. BOARDWALK STREAM CROSSING
- 10. QUEEN CIRCLE TRAIL HEAD
- 11. NATURAL SURFACE LOOP TRAIL EXTENSION
- 12. IN STREAM GRADE CONTROL STRUCTURES CONSTRUCTED WITH NATURAL MATERIALS
 - SUCH AS, NATIVE ROUNDED BOULDERS, LOGS, ROOTWADS, ETC.)
- 13. EXISTING RESIDENTIAL STRUCTURES













... LIGHTER TOUCH DOWNSTREAM

BUTTERY BROOK DOWNSTREAM: THE BACKYARD GULLY

LANDSCAPE CONSTRAINTS **UNCONSTRAINED SETTING URBANIZED/DEVELOPED** UNDEVELOPED/RURAL HEAVY PUBLIC INTERACTION NATURALIZED CONTAMINATION **CLEAN SITE RESTORATION APPROACHES** FORMED CHANNEL SELF-DIRECTED RESTORATION ONE-AND-DONE ONGOING MONITORING/TWEAKS HIGHLY ENGINEERED PROCESS-BASED RESTORATION **HEAVY-TOUCH** LIGHT-TOUCH

HOME BREW DAM UXBRIDGE, MA

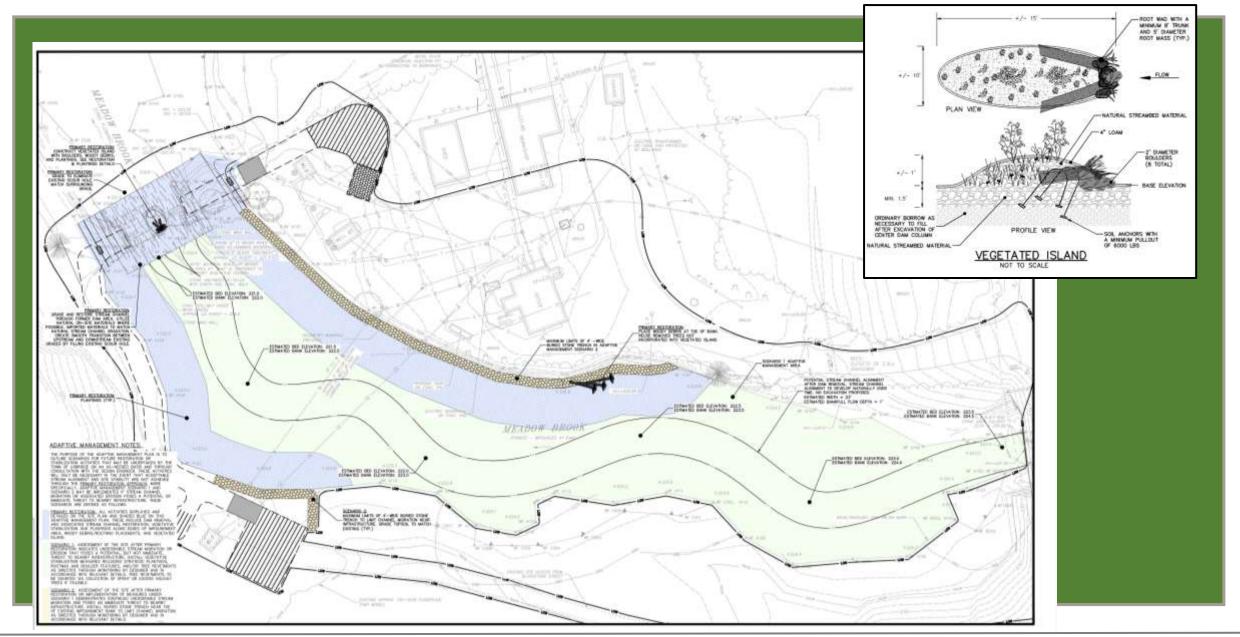
— ADAPTIVE PERMITTING for ADAPTIVE MANAGEMENT —

— AKA: PROCESS-BASED RESTORATION with A FAIL-SAFE PLAN —

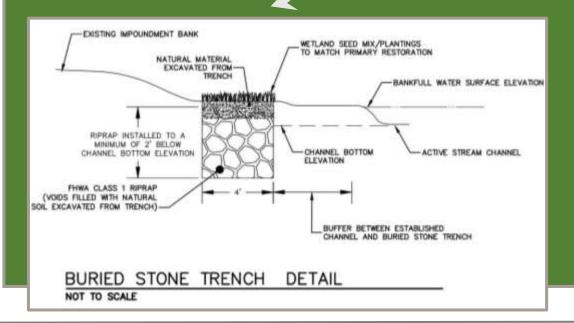


HOME BREW DAM/MEADOW BROOK









ADAPTIVE MANAGEMENT

PERMIT the WORST-CASE SCENARIO

ALLOW CHANNEL TO RE-FORM NATURALLY

MONITOR CHANNEL DEVELOPMENT

APPLY ADAPTIVE MANAGEMENT

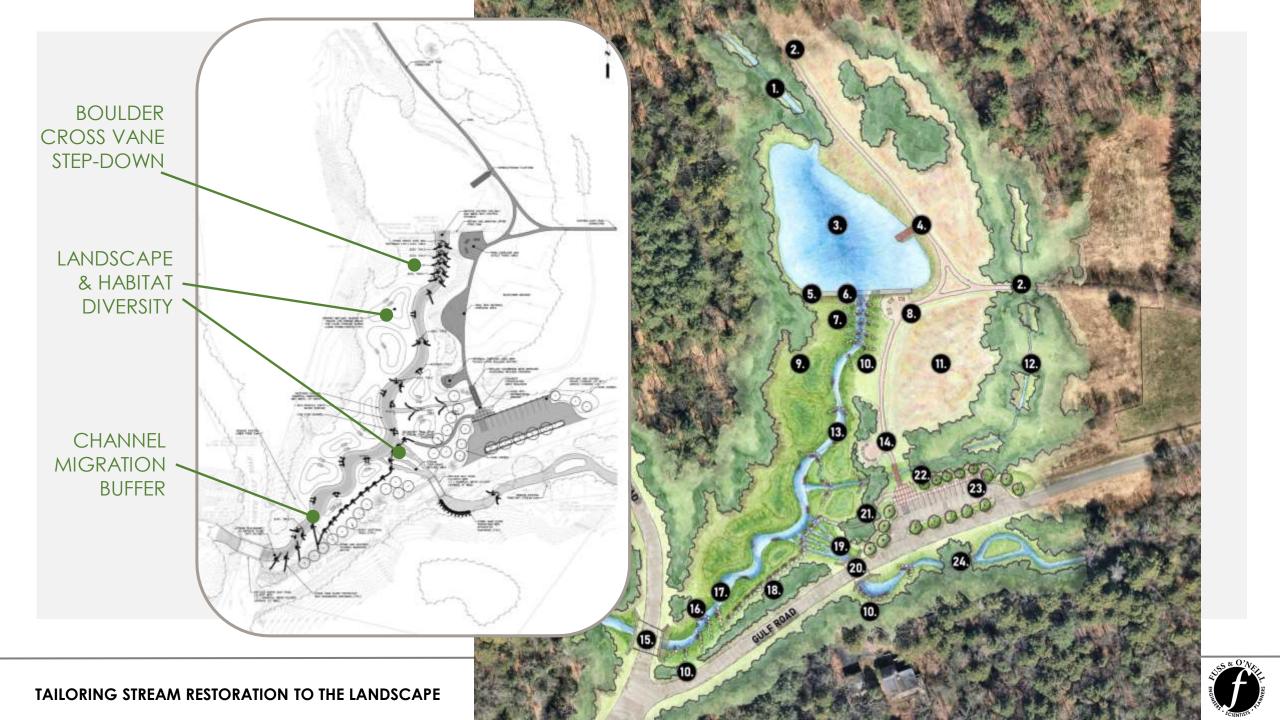
SCARBOROUGH BROOK BELCHERTOWN, MA

— BALANCING PUBLIC INTERESTS WITH FULL NATURALIZATION —



SCARBOROUGH BROOK









TAKE-HOME LESSONS

ONE SIZE DOES NOT FIT ALL → LANDSCAPE CONTEXT IS KEY

SOME THINGS NEVER CHANGE → PUBLIC NARRATIVE/BUY-IN

LESS IS MORE... WHEN YOU CAN GET AWAY WITH IT

WHEN YOU CAN'T ... BUILD ADAPTATION INTO YOUR PROJECT



QUESTIONS?

JULIANNE BUSA, PHD, PWS

SENIOR RESILIENCE SCIENTIST

JBUSA@FANDO.COM

413.333.5469

